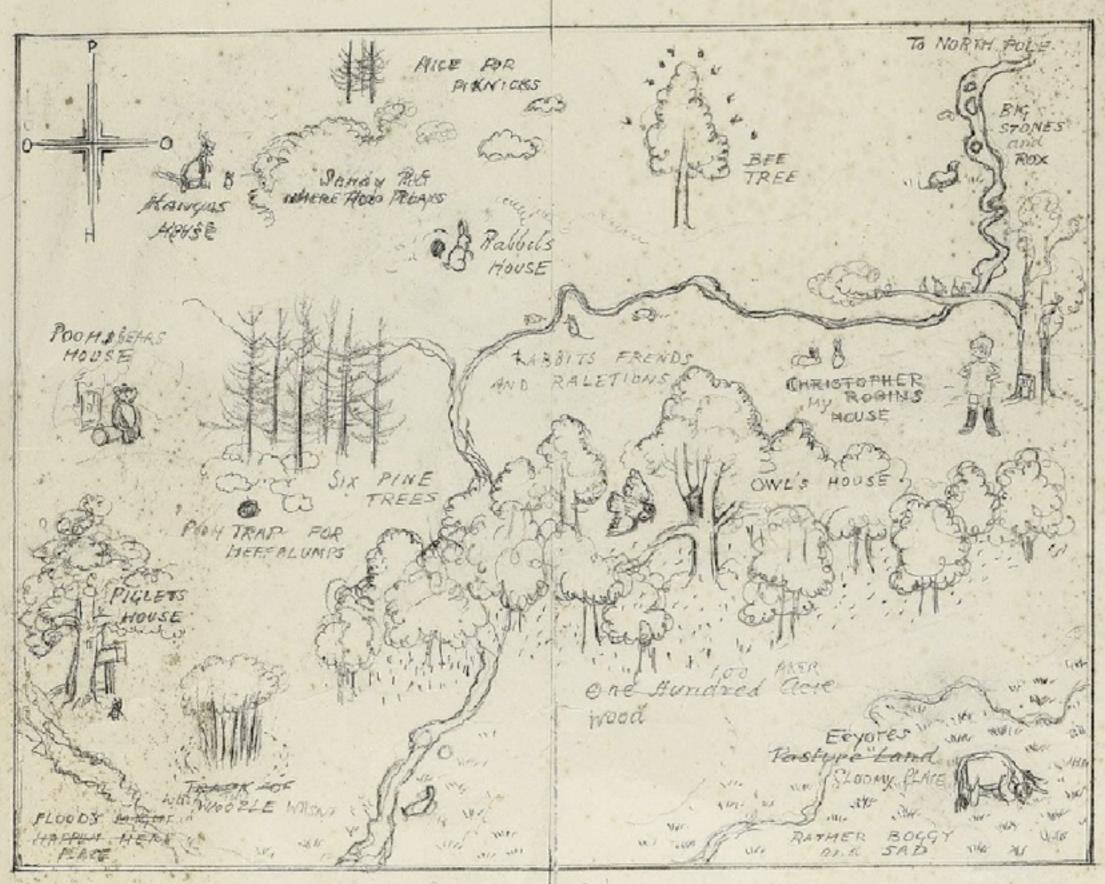
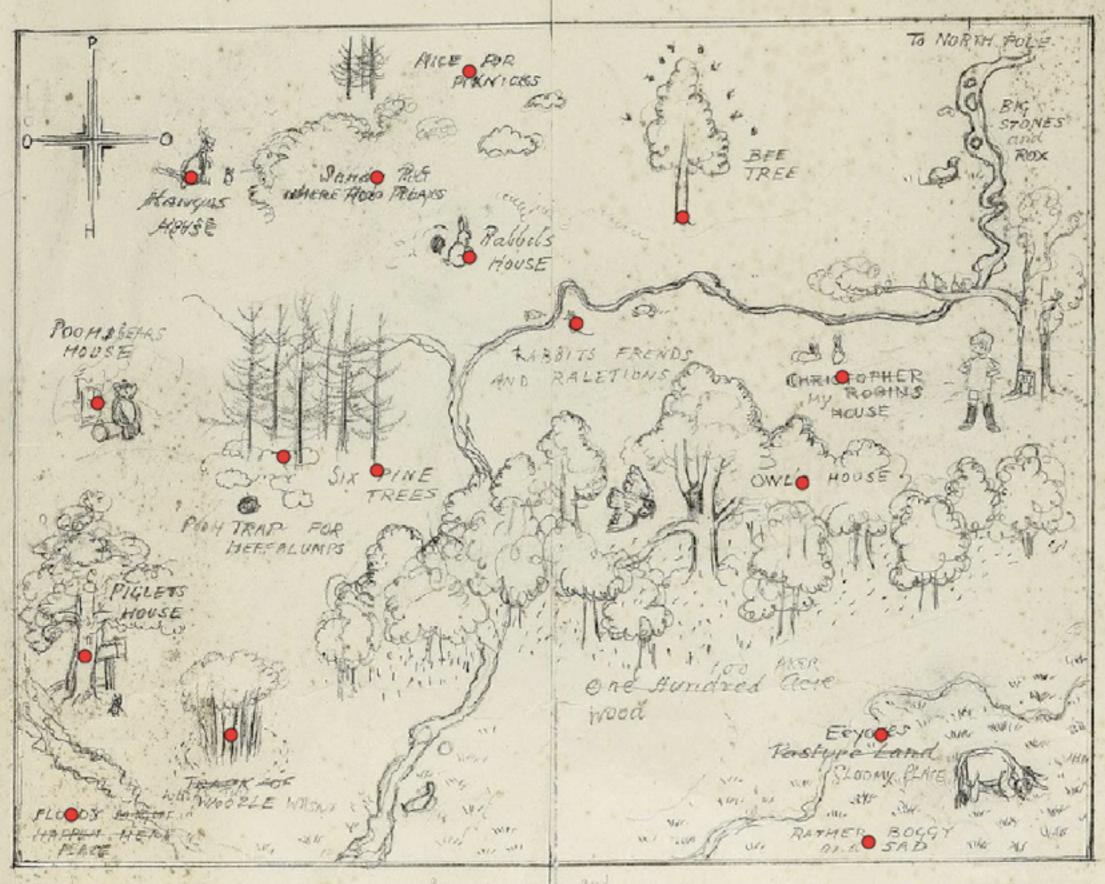
## Tools for Spatial Data



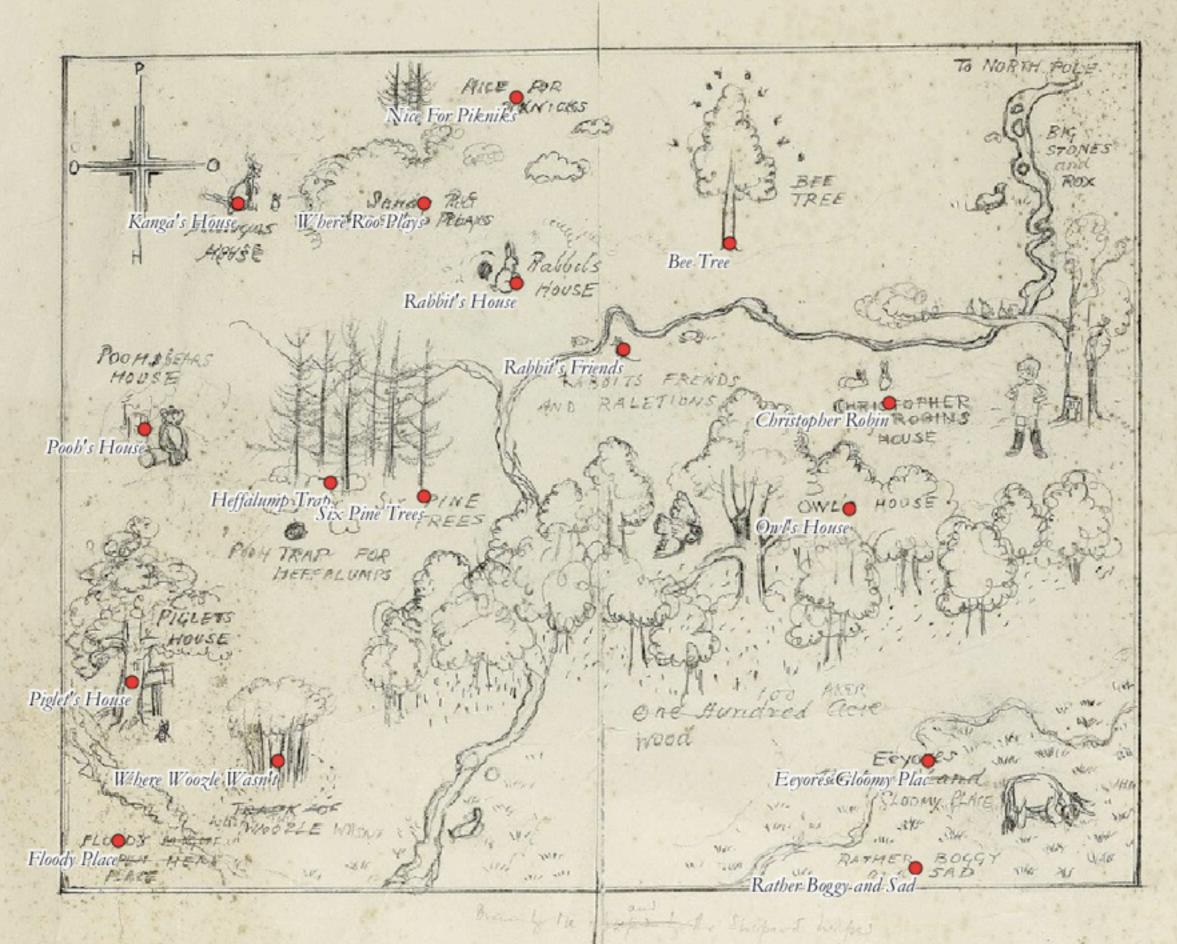
From & the

John John Shipard helper

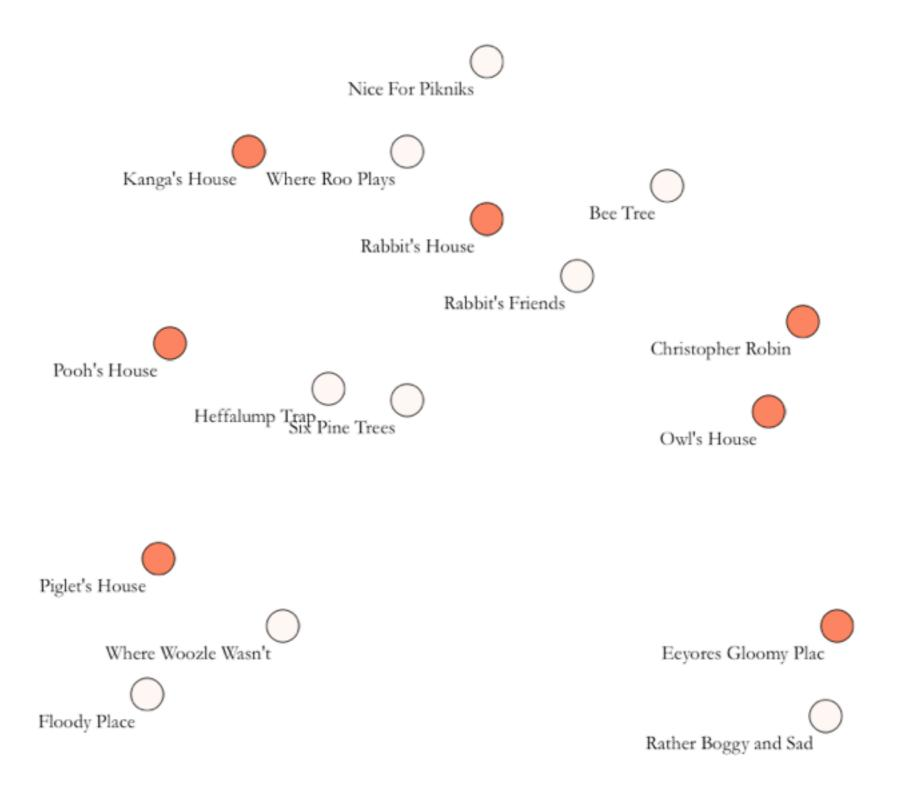


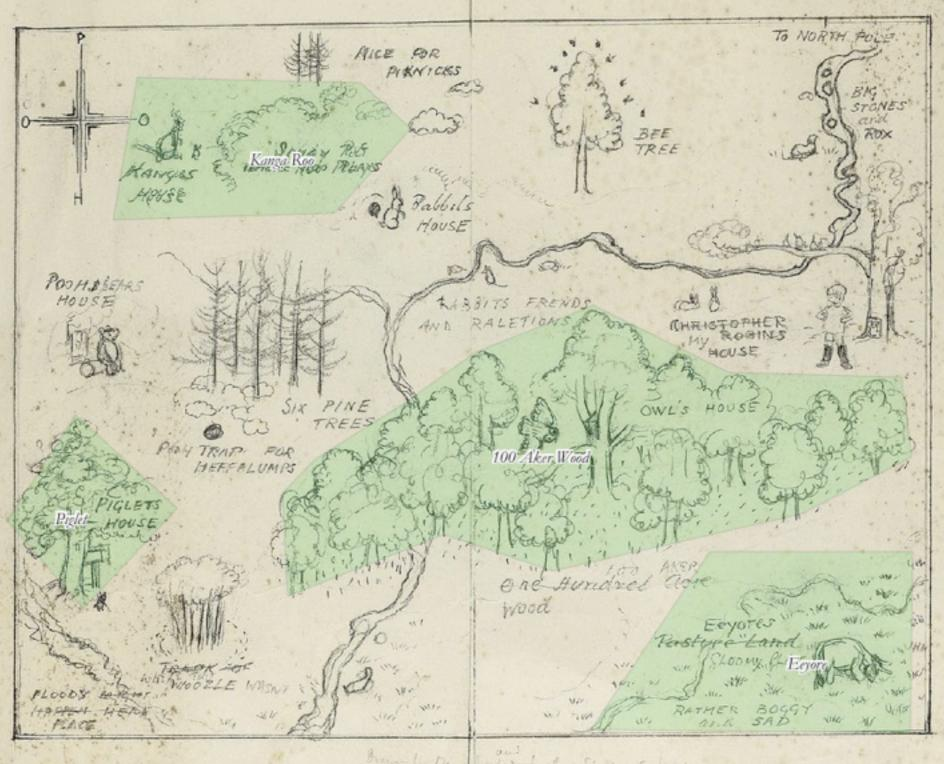
From by the

for the Shipper & helper










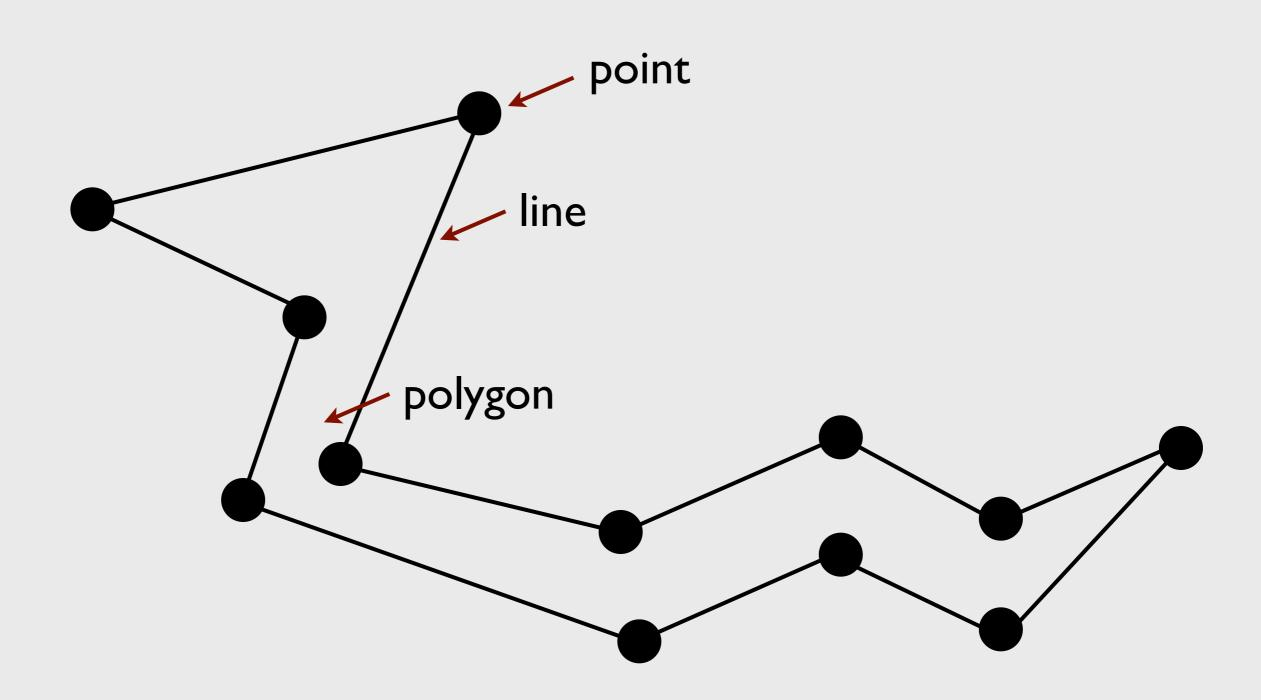
Free & Me

took to the Shiper & helper





## **Vector** Spatial Data



## Shapefile

## **Shapefile Components**

- .shp Feature geometry and position
- .dbf Feature and attribute data
- .shx Links the .shp and .dbf files
- .prj **Projection information**

Coordinate Reference System

