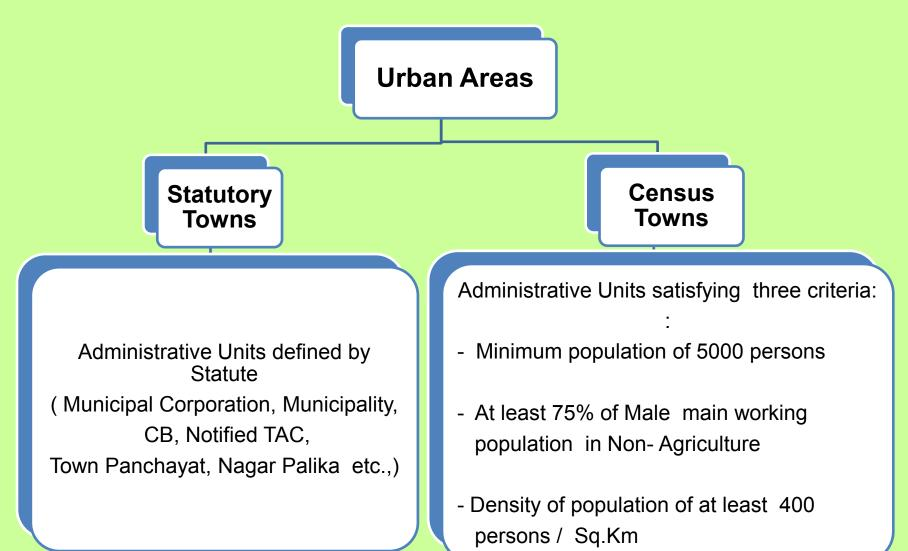
An Analysis of 2011 Census Data on Household Amenities with respect to Drinking Water Sources and Latrine Facilities in Urban Areas of the Country

CPHEEO Ministry of Urban Development

Broad Contents

- Definition and classification of urban areas.
- Household coverage with main sources of drinking water and location as per Census 2011 & comparison with Census 2001.
- Household coverage with different types of latrine facilities as per Census 2011 & comparison with Census 2001.
- Household coverage with bathing facilities and types of drainage connectivity for wastewater outlet.

Definition & Classification



Definition & Classification

i. City:

Towns with population one lakh and above.

ii. Urban Agglomeration:

- Continuous urban spread constituting a town and its adjoining outgrowths
- Must consist of at least a statutory town and its population should not be less than 20,000 as per the 2001 Census.

iii. Out Growth:

 Viable unit such as a village or a hamlet or an enumeration block and clearly identifiable in terms of its boundaries and location.

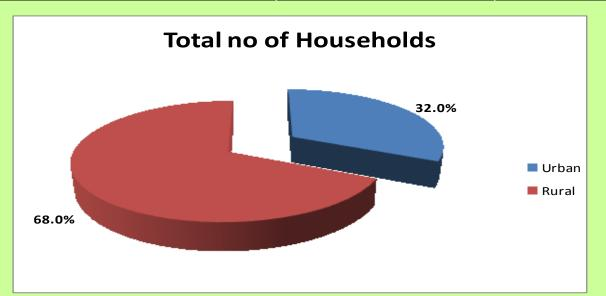
• Like Railway Colony, university campus, port area, military camp etc. which have come up near a statutory town outside its statutory limits but within the revenue limits of a village or villages contiguous to the town. 4

No. of Towns, Urban Agglomerations and Out Growths

Types of Towns/ UAs/OGs	No. of Towns	
	2001	2011
	Census	Census
Statutory Towns	3799	4041
Census Towns	1362 3892	
Total	5161	7933
Urban Agglomerations	384	474
Out Growths	962	981

Total Population and No. of Households

Census-2011	Rural	Urban	Total
Population(Million)	833.1	377.2	1,210.3
Rural-Urban -Distribution	68.8%	31.2%	100.0%
Census 2011	Total Households (in Million)		%
Rural	167.83		68.00%
Urban			32.00%
Total	246.69		100%

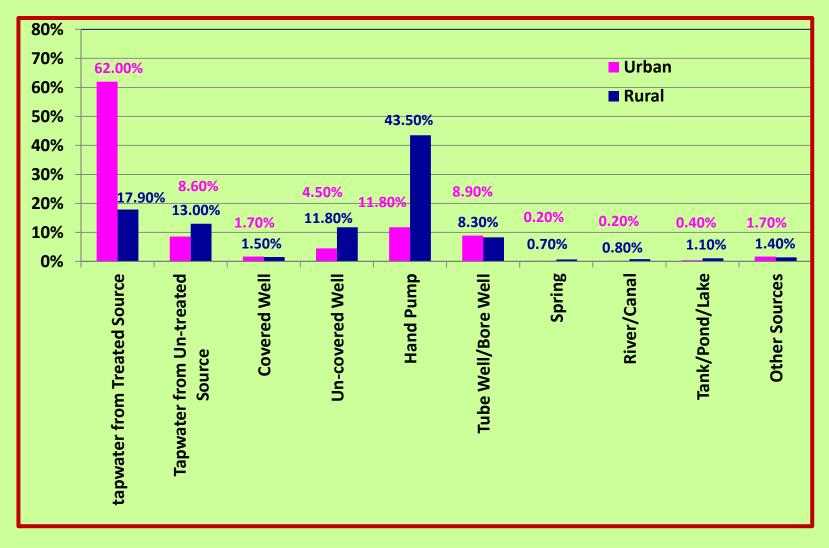


Data on Main Sources of Drinking Water and Their Location

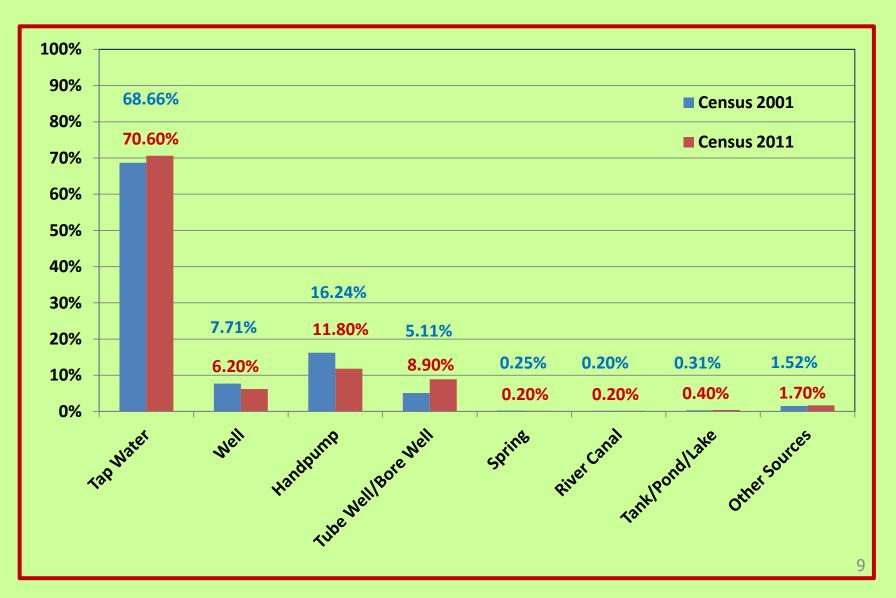
Main Sources:

- Tap water from treated source
- Tap water from un-treated source
- Covered well
- Un-covered well
- Hand pump
- Tube well/borehole
- Spring
- River/canal
- Tank/pond/lake
- Other sources (Tanker supply and bottled water)

HH-6: Households by Main Source of Drinking Water and Location



Distribution of Main Source of Drinking Water and Location

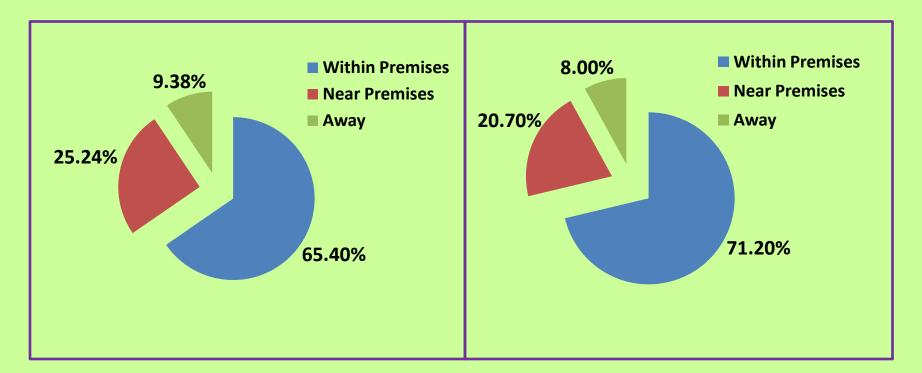


Data on Urban Water Supply Sector

Locations:

- i. Within the premises
- ii. Near the premises (source located within a range of 100 m)
- iii. Away from the premises (source located beyond 100 m)

HH-6: Availability of Drinking Water Source based on Location in Urban Areas



As per 2001 Census

As per 2011 Census

Data on Latrine Facility

i. Flush /pour flush latrine connected to

- Piped sewer system
- Septic tank
- Other system (flushed to streets, plots and drainage ditch)

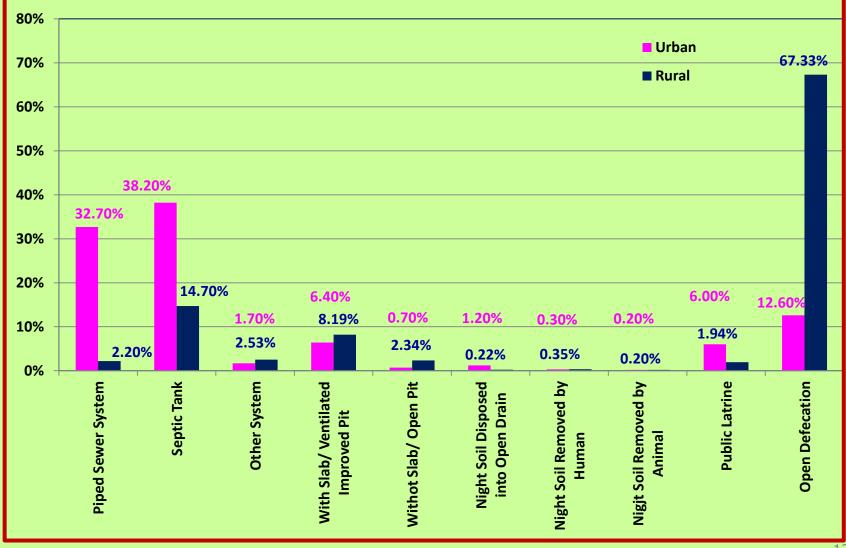
ii. Pit latrines

- With slab/ventilated improved pit
- Without slab/open pit
- iii. Night soil disposed into open drain
- iv. Service latrine
 - Night soil removed by human
 - Night soil serviced by animals

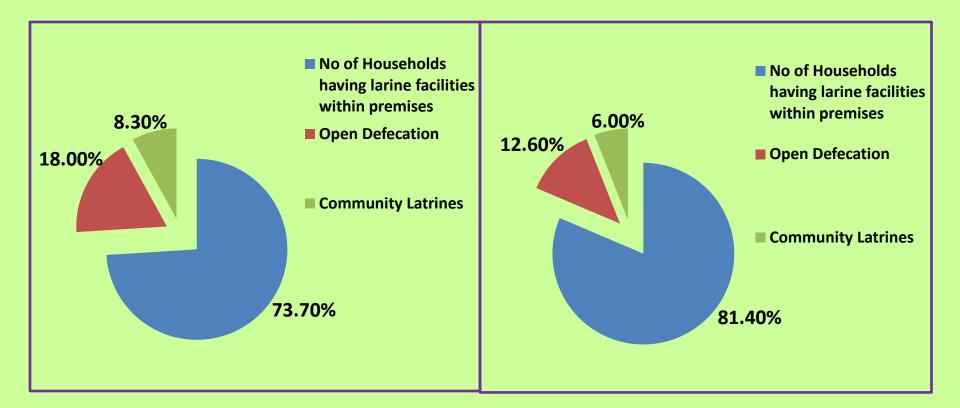
v. No latrine within premises

- Public latrines
- open defecation

HH-8: Households by Availability of Latrine Facility



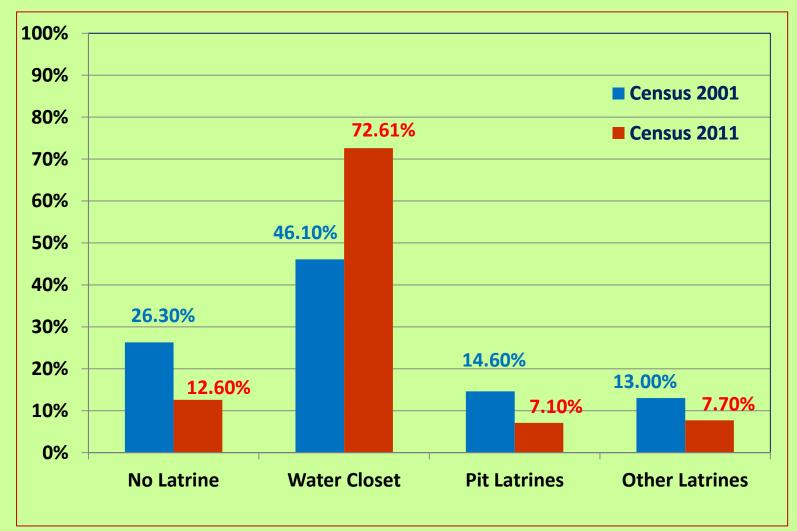
HH-8: Households by Availability of Latrine Facility



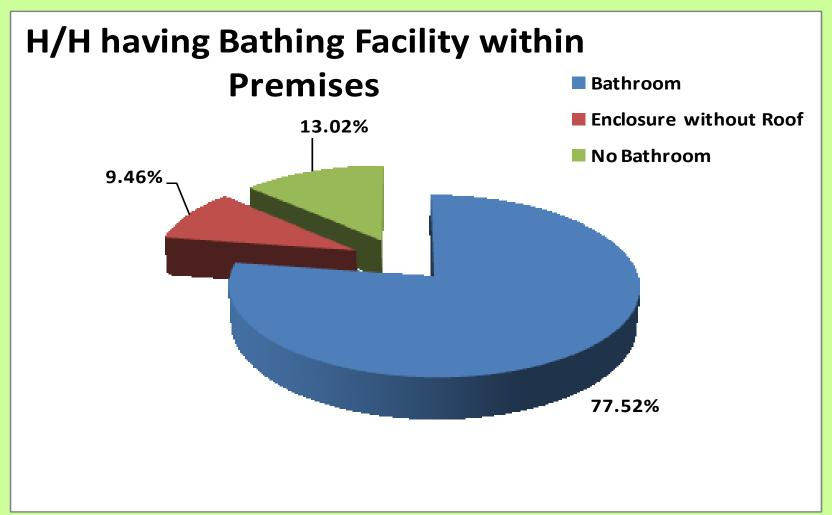
As per 2001 Census

As per 2011 Census

Distribution of Households by Availability of Latrine Facility



HH-9: Households by Availability of Bathing Facility and Type of Drainage Connectivity for Wastewater Outlet



HH-9: Households by Availability of Bathing Facility and Type of Drainage Connectivity for Wastewater Outlet

